



Stakeholder Meeting

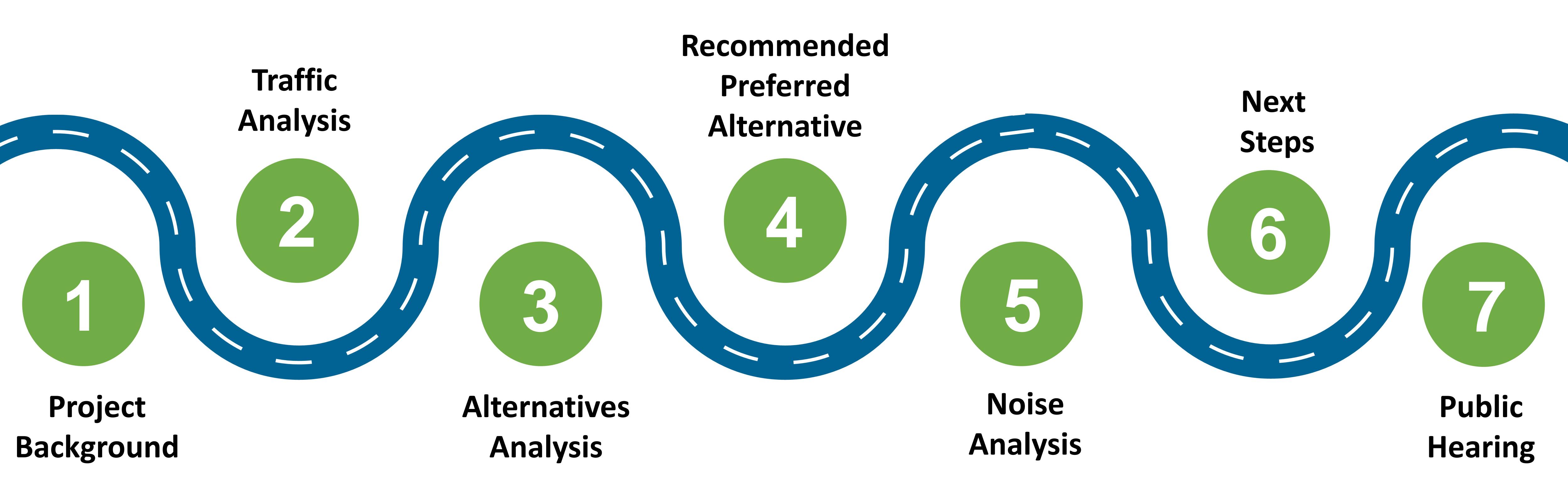
April 13, 2023







## Agenda – Public Hearing Preview









# Project Background





## Purpose & Need

#### Project Purpose

- Improve the operations of the I-526 and Long Point Road Interchange and the I-526 mainline
- Reduce operational conflicts between port-related and local traffic

#### Project Need




Interchange deficiencies



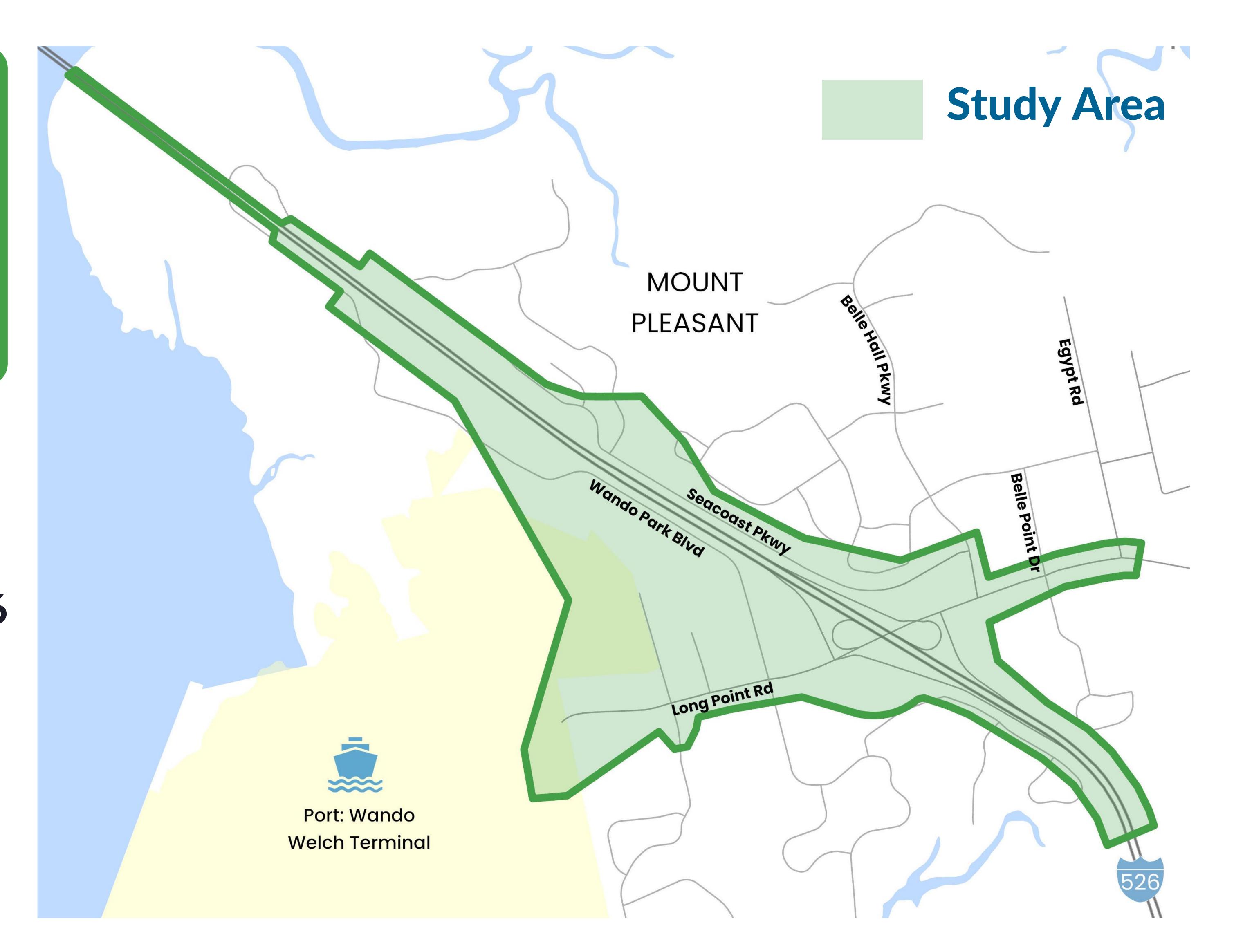
Traffic-related congestion on I-526 and within the interchange



Population & economic growth



Public comment & concerns







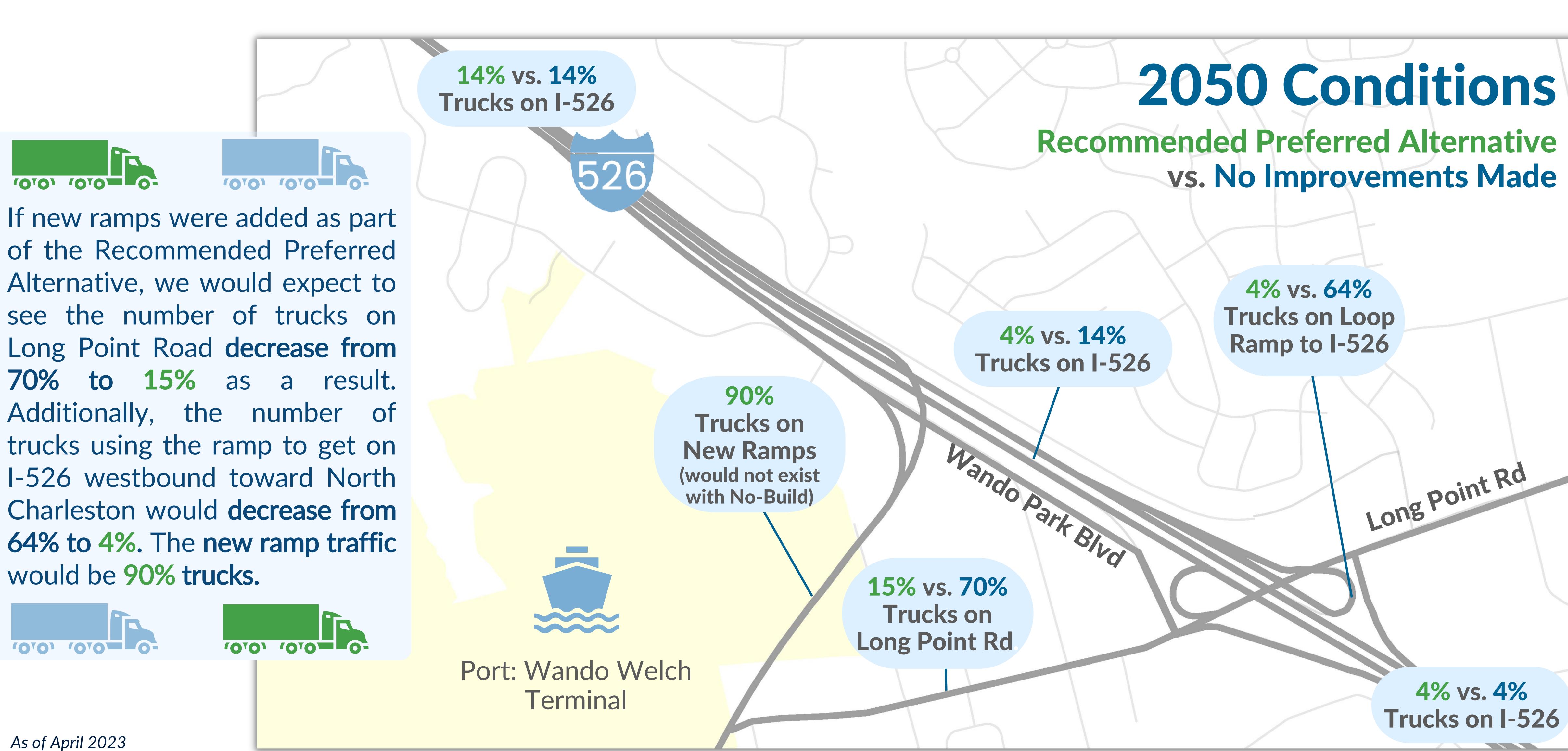
# Traffic Analysis





# Anticipated Truck Patterns

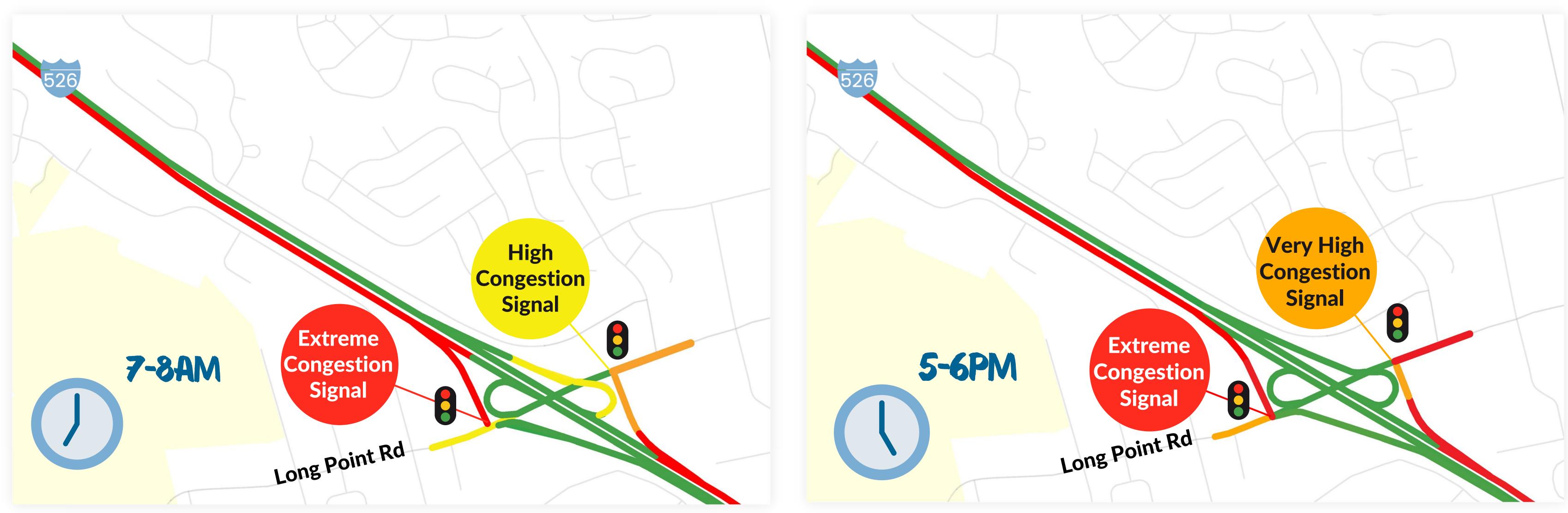
How would truck traffic shift in 2050 with the Recommended Preferred Alternative vs. No-Build?





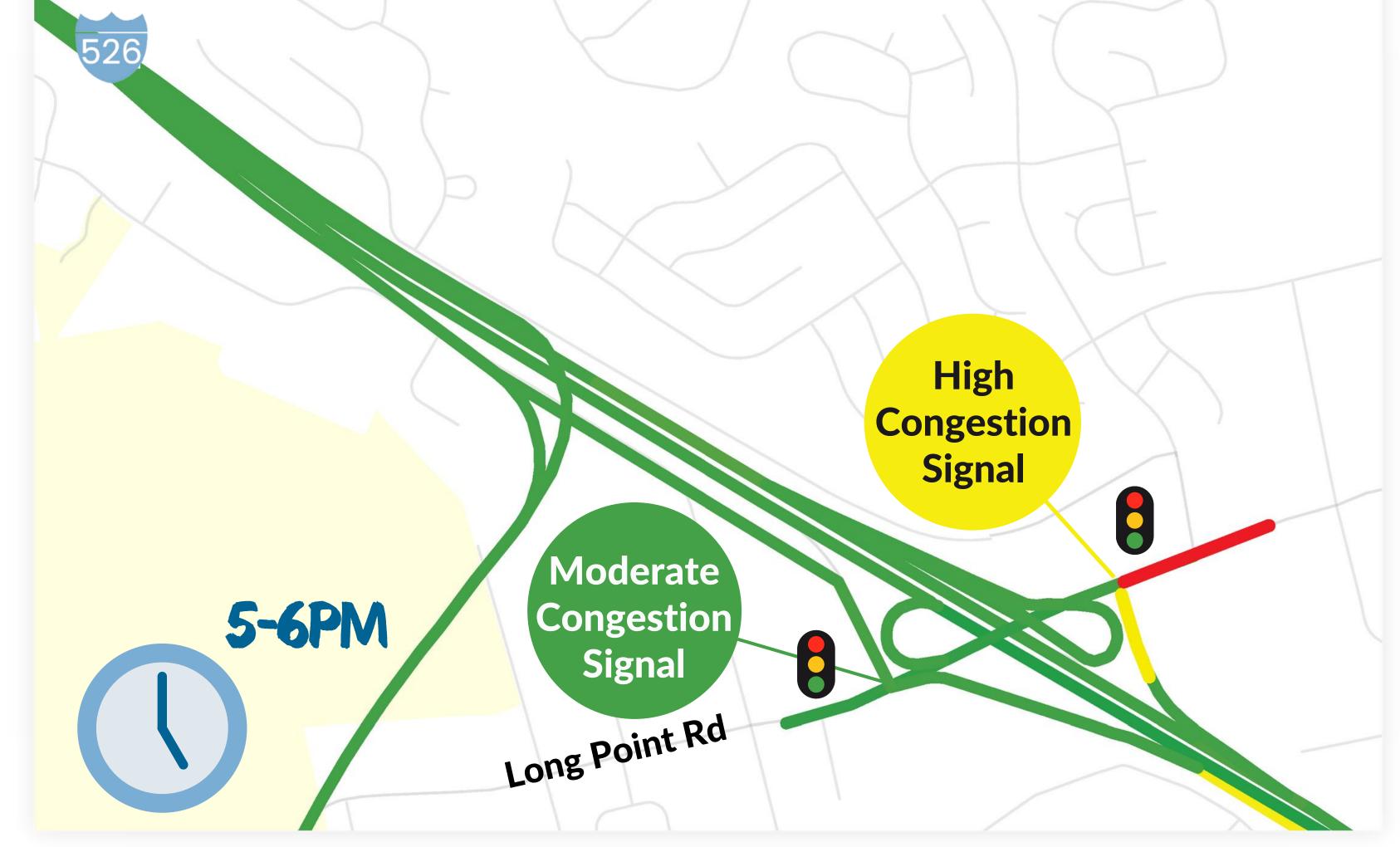
#### Anticipated Traffic Operations

#### 2050 No-Build Conditions

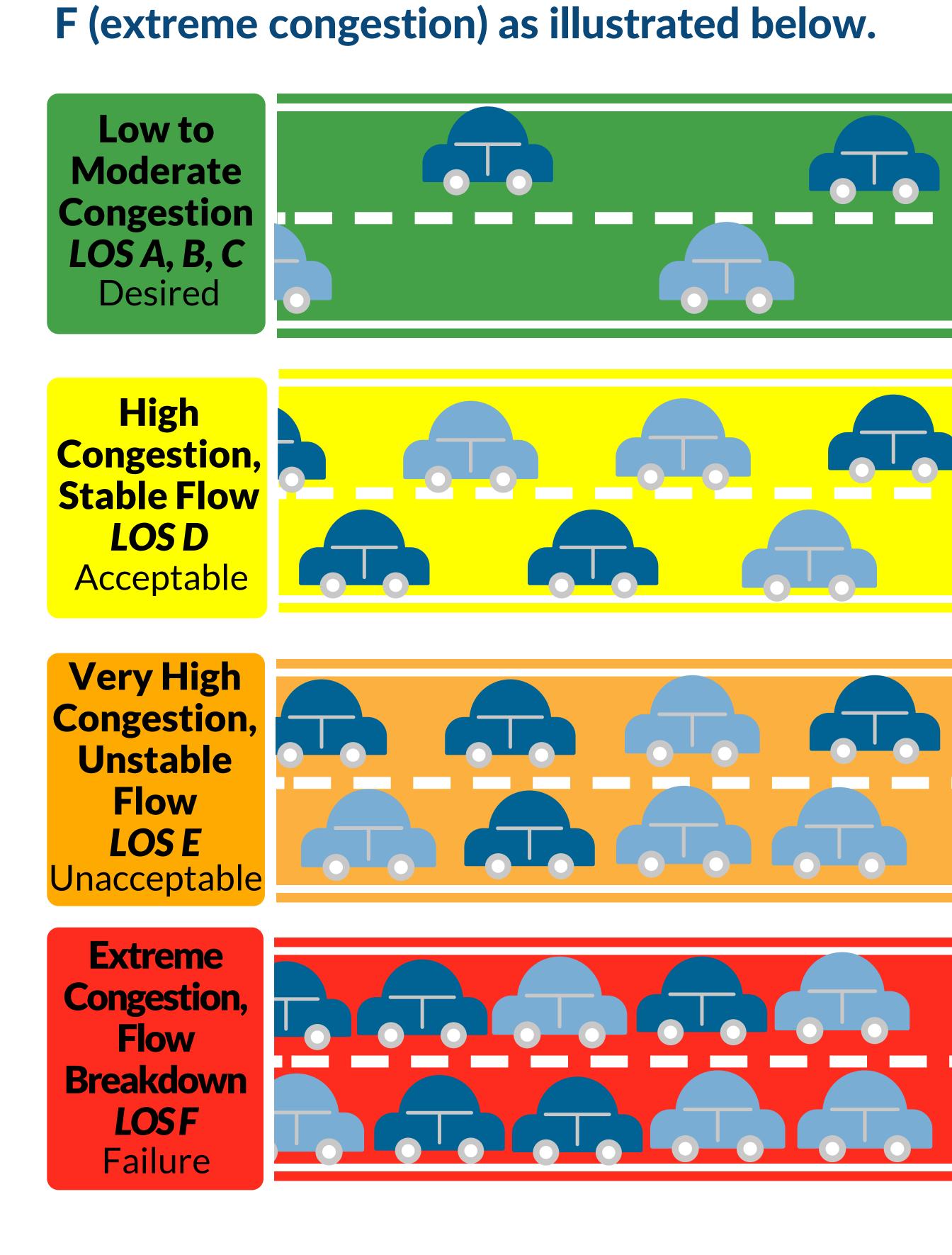


#### 2050 Conditions with the Recommended Preferred Alternative





Level of Service (LOS) is used to measure traffic operations and congestion. It is estimated differently for freeways, intersections, local roads, and ramps. LOS is measured on a scale of A (low congestion) to





Stop & Pause for Questions







# Alternative Analysis





# Alternatives Analysis





#### Step 1 Evaluation

Purpose and Need (Traffic Analysis and Engineering)





Step 2
Purpos

#### Step 2 Evaluation

Purpose and Need (Detailed Traffic Modeling), Engineering, and Project Goals Range of Alternatives



#### Step 3 Evaluation

Purpose and Need (Traffic Analysis), Engineering, Natural Resources, Community and Built Environment, Project Goals

Reasonable Alternatives



The team evaluated the alternatives through a **three-step process** to identify the **Recommended Preferred Alternative**. Greater detail in analysis comes with each level of evaluation.

Recommended Preferred Alternative



# Range of Alternatives



Based on the
Step 2 Evaluation
of the Range of
Alternatives,
Alternative 1
does not meet the
purpose and need
of improving
operations and
reducing conflicts
between portrelated and local
traffic.



Based on the
Step 1 and 2
evaluations of the
Range of
Alternatives,
Alternative 2
meets the
purpose and need
of improving
operations and
reducing conflicts
between portrelated and local
traffic and will
move forward.



Alternative 3: Diverging Diamond Interchange (DDI)

ANTEBELLUM IN.

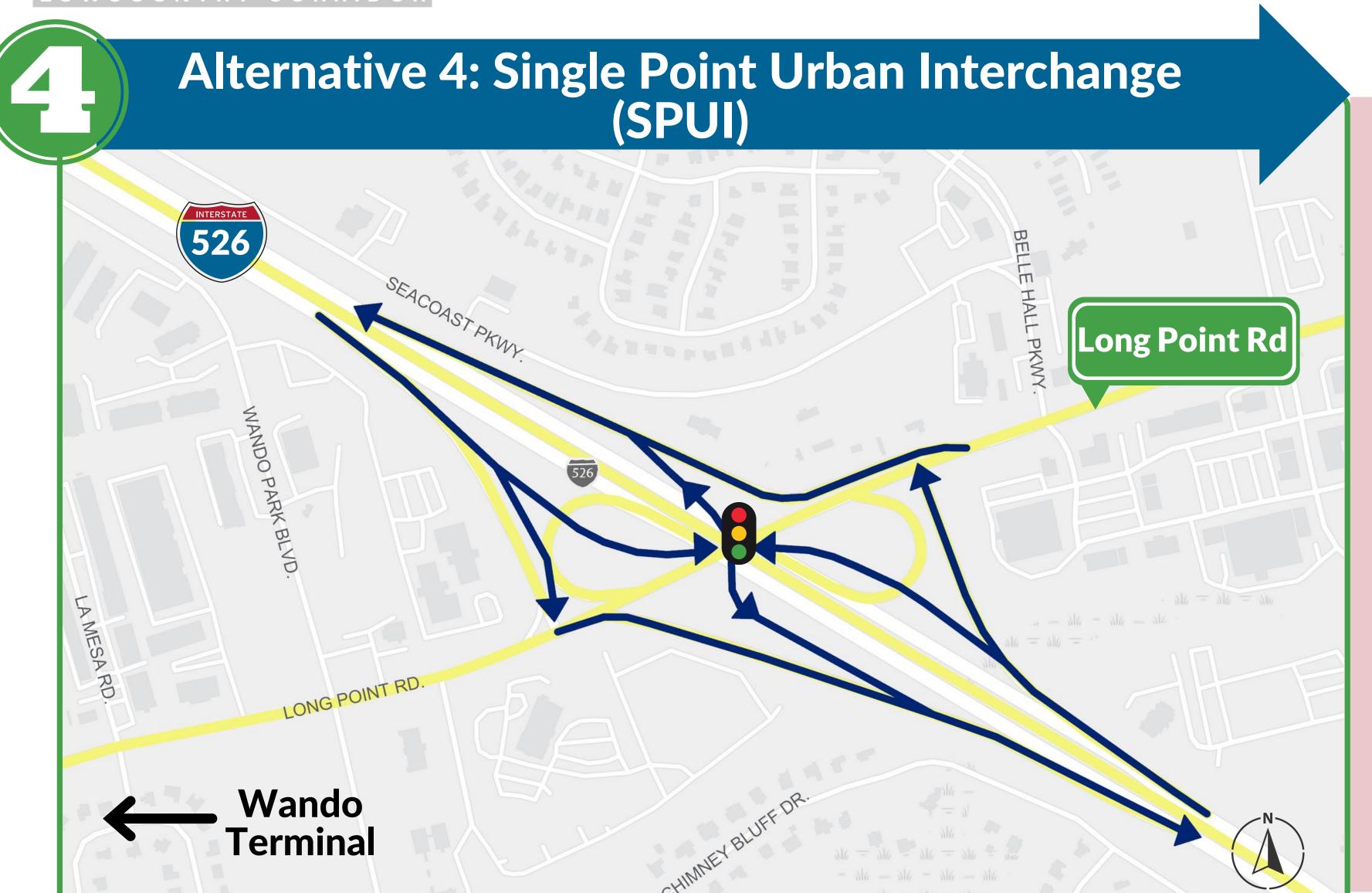
Long Point Rd

Wando
Terminal

Based on the Step 2 Evaluation of the Range of Alternatives, Alternative 3 does not meet the purpose and need of improving operations and reducing conflicts between portrelated and local traffic.



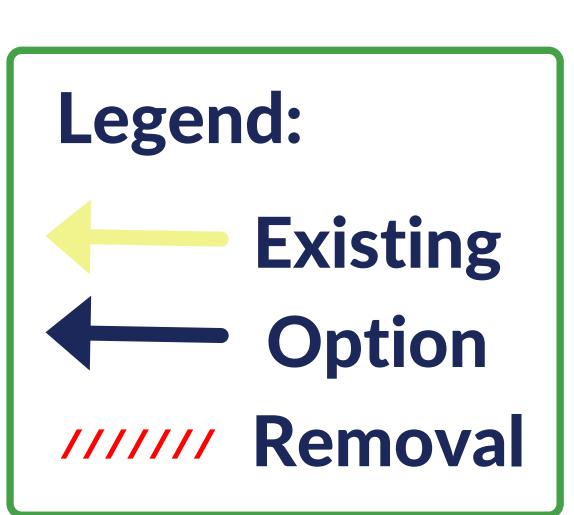
# Range of Alternatives



Based on the
Step 1 Evaluation,
Alternative 4
does not meet the
purpose and need
of improving
operations and
reducing conflicts
between portrelated and local
traffic.



Based on the Step 1 Evaluation, Alternative 5 does not meet the purpose and need of improving operations and reducing conflicts between portrelated and local traffic.



Alternative 6: New Port Access Ramps with Diverging Diamond Interchange (DDI)

Solve Wando Terminal

Based on the Step 2 Evaluation of the Range of Alternatives,
Alternative 6 does not meet the purpose and need of improving operations.



# Potential Impacts Comparison

JE O R	<b>Evaluation Criteria</b>		No-Build Alternative	Recommended Preferred Alternative
		Improves Traffic Operations	No	Yes
	Meets Purpose & Need	Reduces Truck Conflicts	No	Yes
		Meets Project Goals	No	Yes
		Total Potential Relocations	0	54 (includes 2 outbuildings)
		Residential	0	0
	Right-of-Way	Businesses (Unoccupied & Occupied)	0	51
	Impacts	Churches	0	1
		Cultural Resources	0	1
		Hazardous Waste Sites	0	13
		Total Wetland Impacts	0 acres	14.1 acres
		Essential Fish Habitat	0 acres	2.79 acres
		Threatened and Endangered Species	No	May affect
		Preliminary Cost Estimate	<b>\$0</b>	\$280-360 million



Stop & Pause for Questions







# Recommended Preferred Alternative



#### Recommended Preferred Alternative



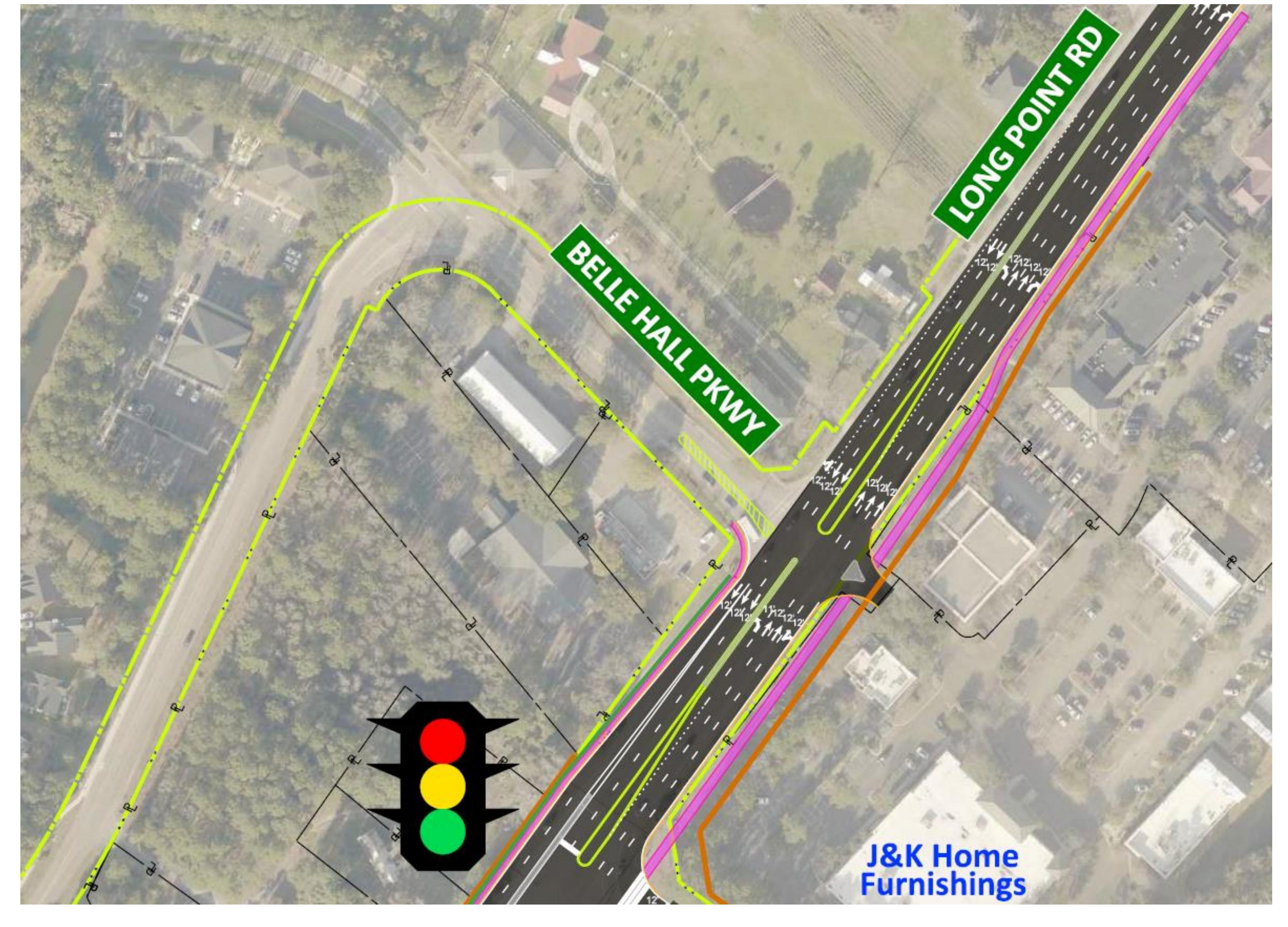




We heard your concerns about Belle Hall

Parkway

Operations at
Belle Hall
Parkway will
remain the same
as they are today!











# Noise Analysis



#### Noise Evaluation



#### What is a noise impact?

- Noise is defined as unwanted or excessive sound
- FHWA and SCDOT have established thresholds, or Noise Abatement Criteria, to determine when noise impacts occur
- These thresholds establish what further analysis is required to determine if noise levels can be reduced as part of a project



#### What are the next steps for the noise analysis?


- Any design changes made after public comments will require a review of the noise analysis
- Noise ballots will be sent out to those who would benefit from the noise wall for their input






# LONG POINT ROAD INTERCHANGE LOWCOUNTRY CORRIDOR

## Recommended Noise Walls











Noise wall is not visible from View F





As of April 2023



Stop & Pause for Questions







# Next Steps



#### Proposed Project Schedule











# Public Hearing Participation Overview



#### Public Hearing



## E In-person

May 2, 2023, 4-7pm

Mount Pleasant Town Hall 100 Ann Edwards Lane

- Open house 4:00-7:00pm
- Formal verbal comment session @ 6:00pm
  - 2 minutes per person
  - Advanced registration required (online or in-person by 5:55)



- ALL materials available online April 17
- Virtual formal verbal comment session via Zoom
  - 2 minutes per person
  - Advanced registration required (online or in-person by 5:55)
- Watch live formal verbal comment session broadcasted on our website
  - No registration required






## Written Public Hearing Comments

Other ways to make your voice heard

Make your comment by May 17, 2023



Project Website
www.526LCCLongPoint.com
Submit a written comment



Project Email info@526LowcountryCorridor.com



In-Person
At the Public Hearing
Paper comment forms will be available



Mail

SC Department of Transportation Post Office Box 191 955 Park Street Columbia, SC 29202-0191









# Stay Engaged



info@526LowcountryCorridor.com



www.526LCCLongPoint.com
View ALL materials online!



www.facebook.com/526Corridor



@526Corridor



Community Office: 5627 Rivers Avenue North Charleston, SC 29406



