526 LOWCOUNTRY CORRIDOR

June 2022 Stakeholder Meeting Joy Riley, PE, PMP, DBIA SCDOT







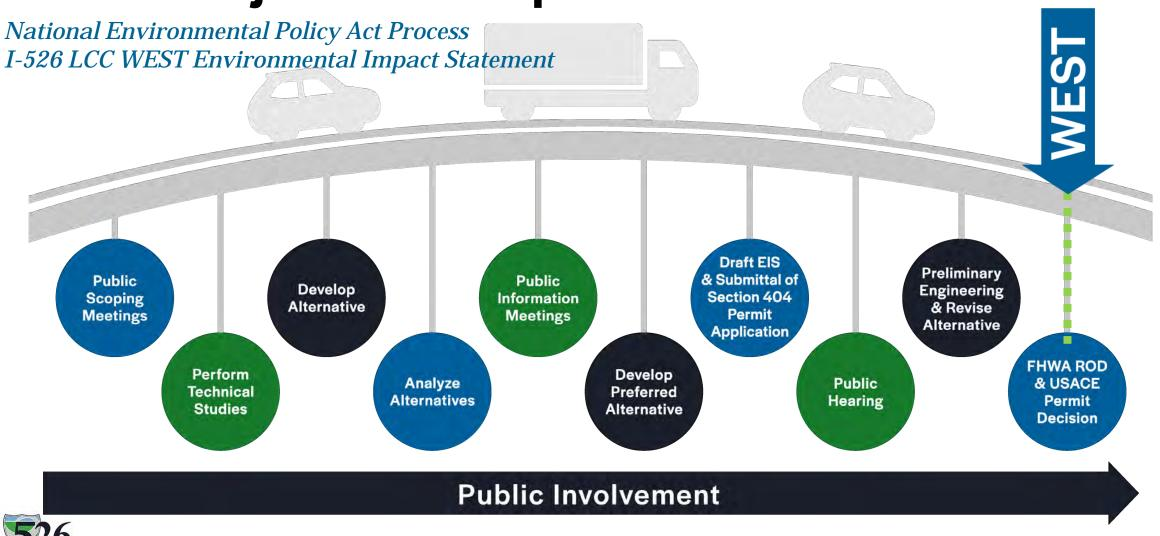


WEST Updates

An Environmental Impact Statement



NEPA Project Development Process







Community Mitigation Plan

Effectively mitigate direct, indirect, and cumulative (recurring) impacts on EJ communities by establishing relationships, building trust, and gathering feedback that will inform decisions on mitigative measures and other aspects of project development

LOWCOUNTRY

CORRIDOR





Additional Changes Coming Soon

- Coordination ongoing with FHWA
- Additional items being considered to increase benefits
- Geared towards increasing the quality of life of the community residents and providing opportunities to increase their generational wealth
- Community Meetings this Summer to reveal revised mitigation plan

YOUR comments made a difference!







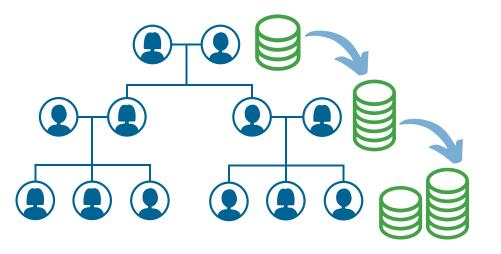
What is Generational Wealth?

Generational wealth allows parents to give their children more options in life by passing down assets like cash, stocks, and property.

Generational wealth also includes the passing down of:



Passing wealth from a previous generation to the next, benefitting the next generation







ADVANCE MITIGATION IMPLEMENTATION SCHEDULE

P R O P O S E D S C H E D U L E Mitigation Schedule is based on approval of environmental documentation without legal challenge; subject to change



Community Mitigation Implementation Schedule



Community Mitigation Schedule Commitment

Will implement all community mitigation *PRIOR* to interstate construction, except:

- <u>Mitigation Barriers</u> would expand the footprint of the project and result in additional ROW impacts
- <u>Railroad Crossing Upgrades</u> in Highland Terrace
- <u>Pedestrian Bridge over Railroad</u> requires railroad approval and flagging operations; may not be feasible prior to interstate construction









Focused Community Outreach

Community Advisory Council (CAC)

Continue to support CAC through publishing of the FEIS/ROD:

- Facilitating regularly scheduled monthly meetings
- Providing logistical and administrative support, as needed.

Project Oversight Committee (POC)

Assist in creating a POC to ensure adherence to commitments in the Final Mitigation Plan:

- Coordinate with technical staff
- Serve as a liaison between the communities and project staff

Organizational Training

Provide organizational training for CAC & community members interested in creating a community advocacy organization









Focused Community Outreach

Community Office

- Maintained through project development, final design & right-of-way phases
- Office Manager, Community Liaisons/Outreach Specialists & Right-of-Way Specialists
- Meeting space for CAC, POC & other stakeholders



Community Resource Guide & Community Workshops

Help sustain livability within affected EJ neighborhoods by increasing residents' access to resources:

- Food Insecurities
- Health & Wellness
- Home Repair
- Financial Assistance
- Minority-owned Businesses
- Referral agencies







Enhanced Right-of-Way Services

Enhanced Advisory Services

- SCDOT ROW Liaison
- Provide advisory services to resident
- Home Buyer Assistance
- Section 8 Coordination
- Affordable Housing Coordination
- Transportation for viewing replacement properties
- Conflict Resolution

NEW (

Acquisition Fairness Program

- Independent Appraisals Paid by SCDOT for second opinion of value
- Owners may be eligible for additional Mitigation Payments to address property values impacted by previous public acquisitions or zoning changes.







Enhanced Relocation Mitigation Assistance



Enhanced Relocation Mitigation Assistance

SCDOT will offer additional supplemental rental mitigation payments based on income and rent for up to an additional 18 months (in addition to 42 months provided under the Uniform Act)

Example Scenario to demonstrate this change:

Average Rent (2 BR apartment) w/ Utilities = \$1967 /month Average incomes in EJ Communities (per census data) = \$20,695 per year 30% of income for affordable housing costs for this individual = \$517Calculation of monthly rent supplement = \$1967 - \$517 = \$1450

42 months of supplemental rents = \$60,884 60 months of supplemental rents = \$86,977

*Actual rent supplements based on each individual's specific income & rent







Affordable Housing for Residential Displacements

UPDATE

Affordable Housing

- Partner with the SC State Housing, Finance & Development Authority to BUILD 100 new affordable housing units as close to the impacted communities as possible
- Partner with a local non-profit to implement a Single-Family Affordable Replacement Housing Program on 20 45 residential lots
- Have direct access to transit & convenient access to the proposed Lowcountry Bus Rapid Transit System
- Developments in compliance with LCRT Transit-Oriented development given priority
- Relocated residents will get priority, remaining units available to other residents in the EJ Communities



Subject to Change





First-Time Homebuyer Program

Financial Literacy & First-Time Homebuyer Counseling

- Financial literacy & first-time homebuyer counseling to displaced residents
- Partnerships with local organizations like Trident Urban League
- Assist residents in securing residential loans & transitioning from renters to homeowners
- Counseling will occur in group & individual classes; start in 2022

NEW

First-Time Homebuyer Grant Program

SCDOT will partner with an agency to administer financial grants for down payment assistance for first time homebuyers



Subject to Change





Community Recreational Amenities

UPDATE

Community Center Facilities and Amenities

Partner with the City of North Charleston to fund the construction of **one replacement community center, two pocket parks**, and associated infrastructure that could potentially include:

- Flexible space/classrooms
- Basketball courts
- Wi-Fi & internet access
- Audio/visual equipment
- Emergency generators & refrigerators (NEW)
- Solar Power (NEW)
- Well-lit facility access
- Shared-use path
- Multiple pedestrian access points

- Crosswalks/traffic calming
- Walkways, user-friendly common space
- Directional signs
- Community garden
- Educational wetland
- Covered shelters/grills
- Mural in the community center
- Parking for the community center near trail entrances







Subject to Change

WEST 526 LOWCOUNTRY CORRIDOR

Community Recreational Amenities







Programs and Activities

Partner with North Charleston: develop programs, services, & arrangements for longterm operation/maintenance of replacement community center & amenities

- Priority given to the 4 EJ communities
- City will encourage 4 EJ communities to apply for jobs at replacement community center
- Potential programs and activities could include:
 - Senior/youth-focused programs & activities
 - Yearly calendar of community center events focusing on community cohesion
 - Access to educational and financial resources for community advocacy and self-advocacy
 - A community garden as educational program & mitigation for the food desert
 - Maintenance of stormwater detention for educational purposes during summer programs
 Subject to Change







WEST 526 LOWCOUNTRY CORRIDOR

Educational & Employment Opportunities

Expanded all programs to be available throughout right-of-way & construction phases!

UPDATE

College Aid Initiative

- Increased fund to \$500,000 (from \$100,000)
- CAC will develop the criteria for eligibility
- SCDOT will distribute the funds

UPDATE

Summer Transportation Institute Program

- Skill-building program to create awareness & expose high school students to transportation careers
- Priority to students from Impacted Communities for up to 50% of the slots/year

Pre-Employment Training

 Provide training & job readiness skills to individuals from impacted EJ communities

UPDATE

School-to-Work Program

- Partner with organizations to develop schoolto-work employment programs in construction, engineering & transportation
- Internship program funded by SCDOT for 20 internships (increased from 10) to high school students, college students and young adults up to age 25 from the impacted EJ neighborhoods (during ROW) Subject to Change



Priority will be given to residents of Ferndale, Highland Terrace, Joppa Way, Liberty Park, and Russelldale. However, residents from all neighborhoods identified in the I-526 Environmental Justice (EJ) analysis report are eligible to participate.





Internships start this summer!

UPDATE

Summer 2022 School to Work Opportunities

- Intern at Community Office & assist with outreach
- Internship at SCDOT Charleston office to learn about construction & maintenance careers
- Summer Transportation Institute held at Benedict College; EJ community residents will be prioritized but program open to all students
- CDL Training continues to be available for those 18+

Priority will be given to residents of Ferndale, Highland Terrace, Joppa Way, Liberty Park, and Russelldale. However, residents from all neighborhoods identified in the I-526 Environmental Justice (EJ) analysis report are eligible to participate.





Educational & Employment Opportunities LOWCOUNTRY CORRIDOR

Expanded all programs to be available throughout the right of way and construction phases!

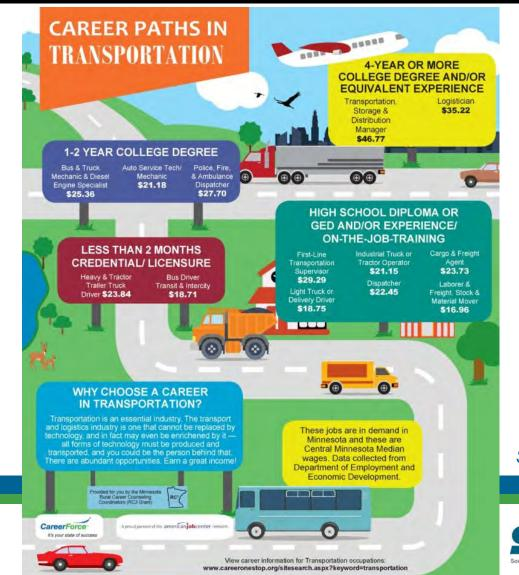
NEW

Careers in Transportation Education Program

- Provide awareness, skill building & expose students & young adults to transportation careers
- Transportation Technology Education

Priority will be given to residents of Ferndale, Highland Terrace, Joppa Way, Liberty Park, and Russelldale. However, residents from all neighborhoods identified in the I-526 Environmental Justice (EJ) analysis report are eligible to participate.









Small Business Development Program

NEW

Small Business Development Program

- Bring awareness to generational wealth benefits of entrepreneurship
- Partner with organizations and other disadvantaged business enterprises to develop and deliver an educational program that empowers those interested in learning more about starting a small business enterprise
- Awareness to small business resources and orientation to the benefits and programs offered
- Information sessions & recruitment opportunities to work on the I-526 LCC projects





Our DBE Certification is recognized by 27 partners in SC!



Subject to Change



Our SBE Certification increases your opportunities for contracts in the transportation industry in SC.



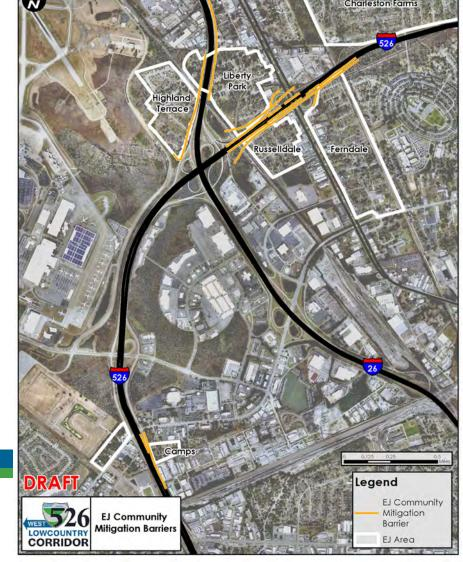


Mitigation Barriers

UPDATE

Mitigation Barriers

- Highland Terrace and Liberty Park: Along the eastbound and westbound sides of I-26 and I-526 and Remount Road interchanges
- Liberty Park: Along westbound side of I-526 between the Rivers Avenue and I-26 interchanges
- Russelldale and Ferndale: Along eastbound side of I-526 from I-26 interchange to east of CSX railroad tracks
- Camps: Along the eastbound side of I-526 and the eastbound exit ramp at the Montague Interchange





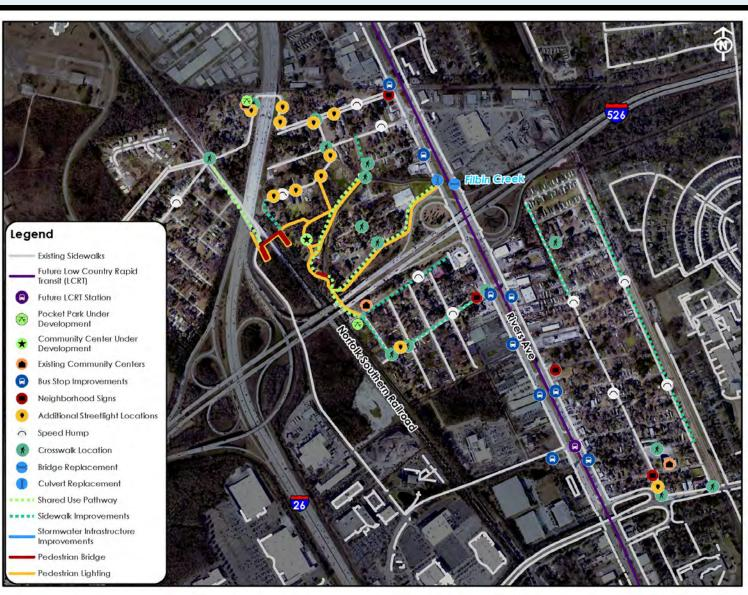
Community Enhancement Initiatives

Community Infrastructure Enhancement Plan (CIEP)

Improvements to:

- Bike/Pedestrian Connectivity & Safety
- Bus Shelter Amenities
- Pedestrian Lighting
- Traffic Calming Measures
- Stormwater Infrastructure
- Landscaping and Aesthetics
- Railroad Crossing Upgrades
- Pedestrian Bridges





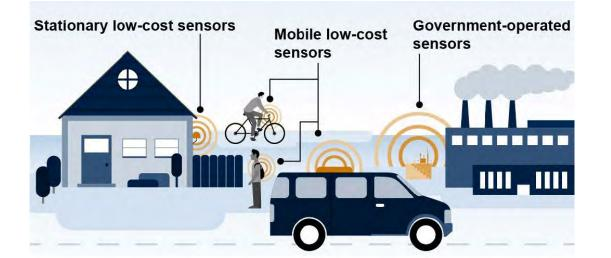


Community Air Quality Monitoring Program

NEW

Community Air Quality Monitoring Program

- Fund the purchase/installation of Particulate Matter 2.5 Sensors
- Sensors placed in all 4 impacted EJ communities
- Sensors provide real-time data online
- Sensors in place during construction
- SCDOT will develop an implementation plan and a response plan for elevated levels









Larger Community Office?

Gas Lite Square

5605 Rivers Avenue North Charleston

NEW

- Larger Space
 - Same Convenient Location
- 2-3 Bathrooms
- More Offices
- Larger Meeting Space

Gas Lite Square Shopping Center 5601 Rivers Avenue, North Charleston, SC 29406 RETAIL SPACE FOR LEASE

2133 5603-A 5603-B 5605-B 5605-A 5627 5629 5631 5609 5625 5633 5635 5637 5643 5607 5611 5617 5621 5623 5641 5647 5649

SUITE TENANTS

5603-A	Charleston Imaging
5603-B	Kasada Beauty Supply
5605-A	AVAILABLE - 4,130 SF
5605-B	LaundroLab
5607	Salon Zoë
5609	Geico
5611	Alamo
5617	Home Decor Outlets

5621	Dolphin Dental Group
5623	Oriental Cuisine
5625	Cora Physical Therapy
5627	SCDOT
5629	Seafood Pot
5631	Blades

- 5633 Spine Pain Center
- 5635 Americash Cash Loans

- 5637 All Nails
- 5641 West Marine
- 5643 Gas Lite Liquors
- 5647 Ginza Sushi
- 5649 Boost
- 2129 AVAILABLE 570 SF
- 2133 Enterprise













EAST Updates

A Planning & Environmental Linkages Study





I-526 LCC EAST Study Area

Virginia Avenue to US 17

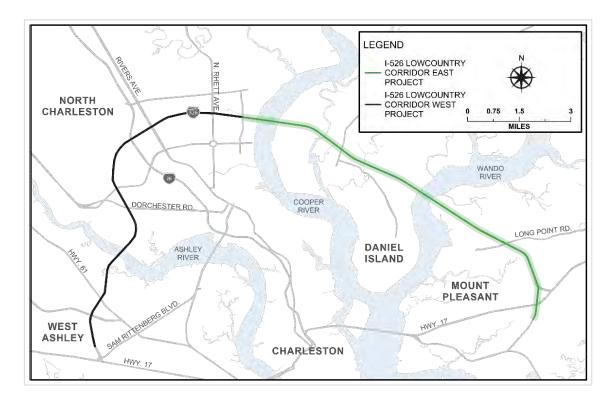








major bridges over navigational channels –Don Holt Bridge & Wando River Bridges









What is a PEL?

2

Tool for creating efficiency in transportation development

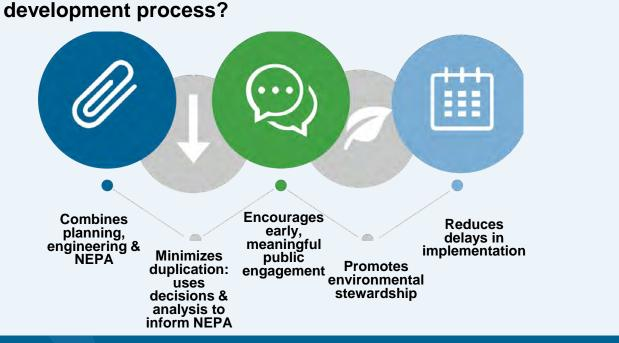
What are the Benefits of including a PEL Study in the project

Considers environment, community & economy

Collaborative & integrated approach to decision-making

Who Participates?

3





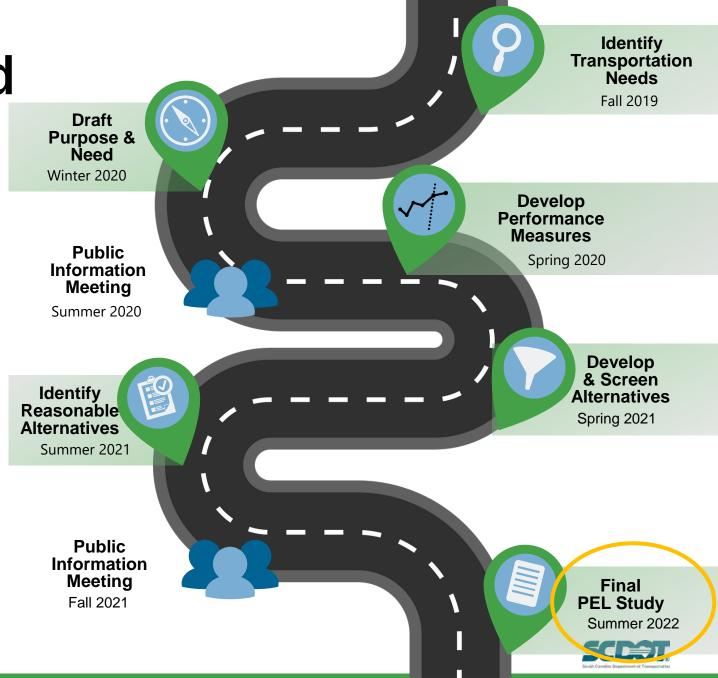




PEL Study Completed Milestones

- PEL Initiation (FHWA Concurrence) March 23, 2020
- MetroQuest Survey
 May 14 August 15, 2020
- Public Information Meeting (Online) July 15 - August 15, 2020
- Purpose & Need (FHWA Concurrence) February 18, 2021
- Concepts Development & Preliminary Screening April/May 2021
- Public Information Meeting October 26 & 27, 2021

CORRIDOR





Purpose & Need

Project Purpose

The purpose for transportation improvements along this corridor is to improve travel time reliability & reduce congestion along I-526 from Virginia Avenue in North Charleston to US 17 in Mount Pleasant.

Project Goals

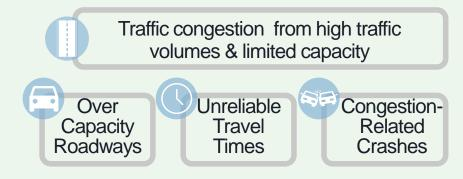
- Compatibility: Align with local land use plans & projects
- Demand: Accommodate increased numbers of vehicles
- Seismic: Design any new roads or bridges with new earthquake standards
- Connectivity: Improve connections with local ports, railway facilities, and transit

- Safety: Reduce traffic-related crashes
 - Multimodal: Enhance movement through the corridor including other modes such as carpool, transit, walk, or bike
 - Technology: Accommodate future transportation technologies for vehicles, system monitoring, driver information, and traffic operations

Identified Needs

Mobility

This is a busy corridor supporting a large number of people, goods, and services. The key issues are:



Roadway Deficiencies

The current roads, bridges and interchange ramps are not designed to handle the current or future traffic demands. The key issues are:





526 EAST CORRIDOR Public Meeting Summary





Public Information Meeting 2

How People Participated

Official Comment Period October 11 - December 1, 2021



526LowcountryCorridor.com/eastvpim2021 Live, October 11, 2021

The Public Information Meeting webpage contained all the materials you would have seen at the inperson meeting.

A mailed public information meeting packet was available by request by calling 843.258.1135 or emailing info@526LowcountryCorridor.com.



In-person Public Meetings

Tuesday, October 26, 2021 5-7 PM R. L. Jones Center 391 Egypt Road, Mount Pleasant, SC

Wednesday, October 27, 2021 5-7 PM

Felix C. Davis Community Center 4800 Park Circle, North Charleston, SC CARTA Routes 13 & 104

Spanish translation services were available at all meetings.

How People Commented

Project Website

526LowcountryCorridor.com Fill out a comment form on the project website.



843.258.1135 (Call Us)

Press "2" to leave a verbal comment. Comments will be limited to 2 minutes.



Project Email

info@526LowcountryCorridor.com



Joy Riley, PE, PMP, CPM, DBIA SC Department of Transportation Post Office Box 191 955 Park Street, Room 401 Columbia, SC 29202-0191

Comments Received

Public Information Meeting 2: Fall 2021

CORRIDOR

558 Total Comments

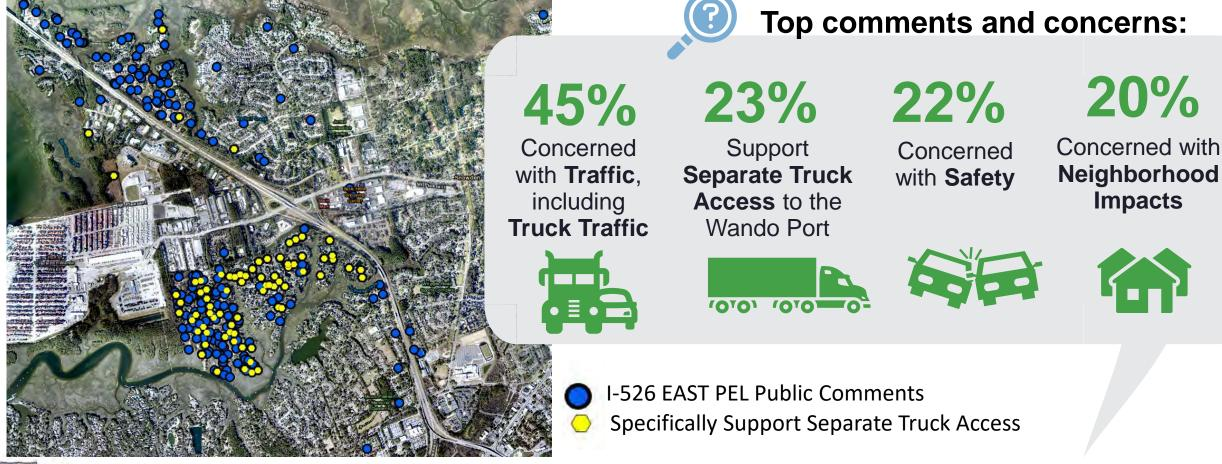
Official Comment Period: October 11 – December 1, 2021





Public Information Meeting 2: Public Input

Public Information Meeting: Fall 2021







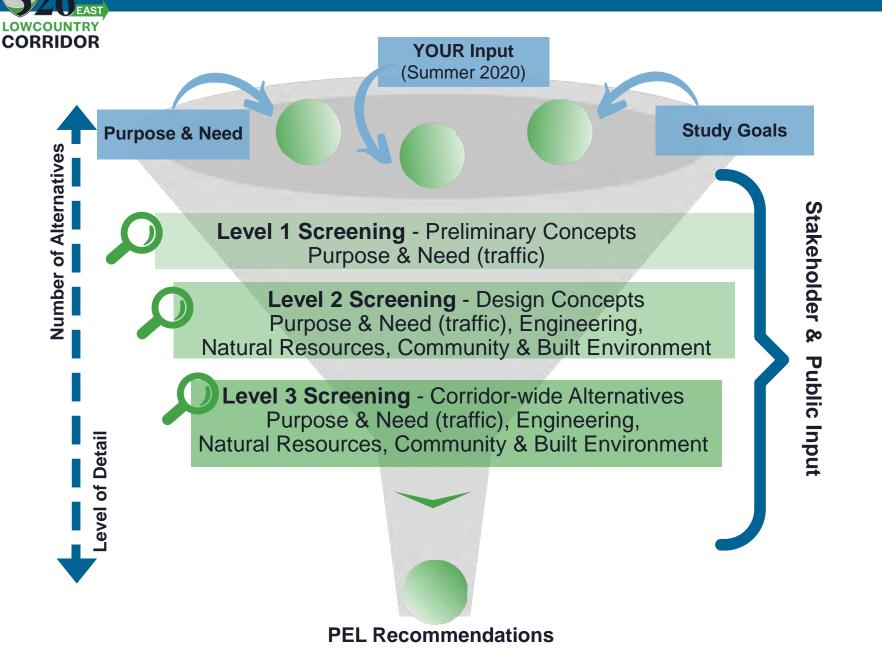




Where are we now?



Alternatives Concepts Screening Process



How were the alternative concepts evaluated?

The project team evaluated the alternatives through a three-step screening process to identify the reasonable alternatives that are presented today.

Each level of screening included a more detailed analysis of the alternatives. As the process progressed, poorly performing alternatives were removed from further review.

The resulting alternatives are proposed to be carried forward into the NEPA process.

Your comments made a difference!

We heard your concerns!

After the public information meeting, the project team evaluated additional options to improve the operational issues and reduce environmental and community impacts between the Wando River and Long Point Road.

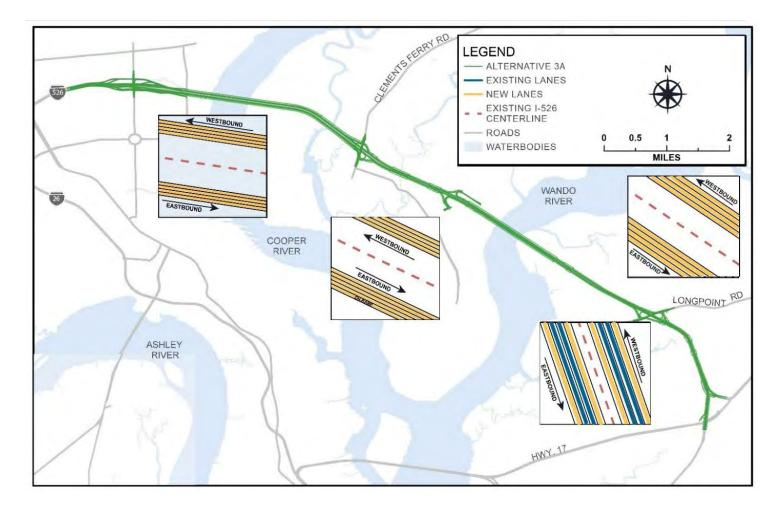
As a result, the team developed an additional alternative.





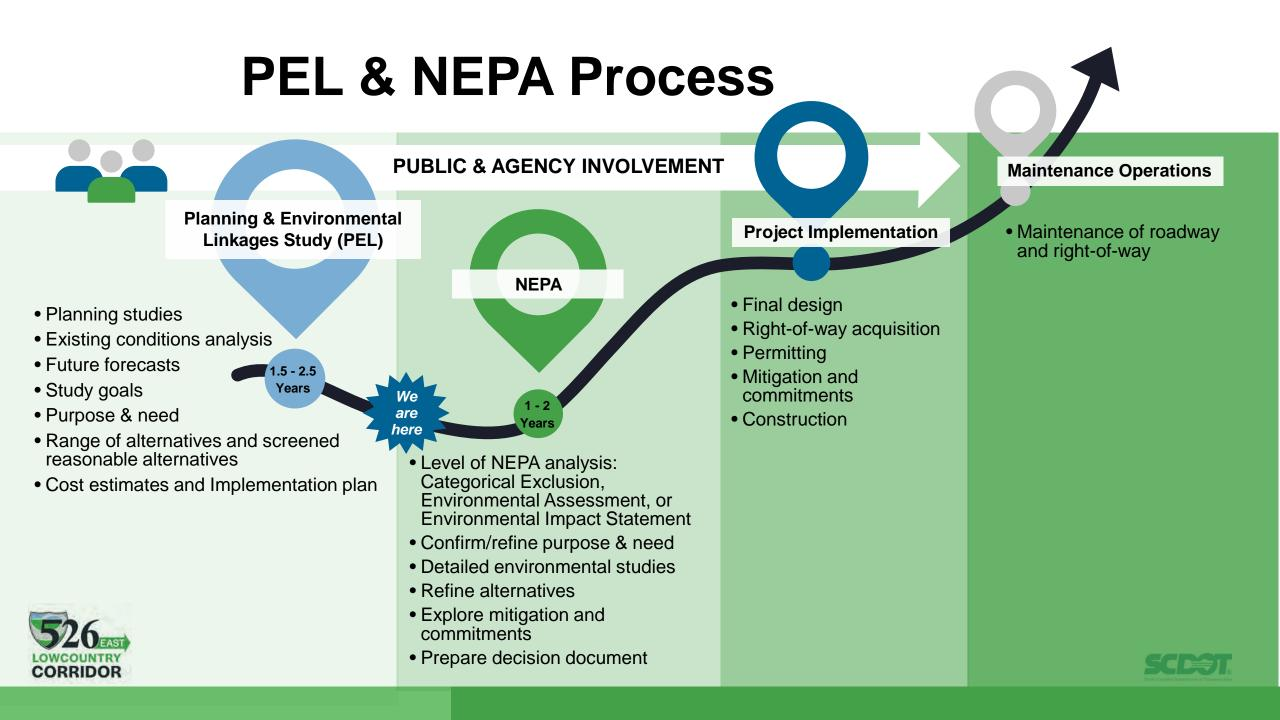
New Alternative: Alternative 3A


- Replace Don Holt bridge with 2 new 4-lane bridges on either side of the existing bridge
- Replace Wando bridges with 2 new parallel 2-lane bridges, remove existing bridges, then widen newly built bridges to 4 lanes



















I-526/Long Point Road Interchange Project

An Environmental Assessment (EA)



Why are improvements needed?



Traffic-related congestion on I-526



Population & economic growth

Residential & Commercial expansions, Port growth



Interchange deficiencies



Public comment & concerns



Long Point Road Interchange Deficiencies

Existing interchange ramps have geometric deficiencies that do not accommodate existing & future traffic volumes & contribute to inadequate mobility and travel times.

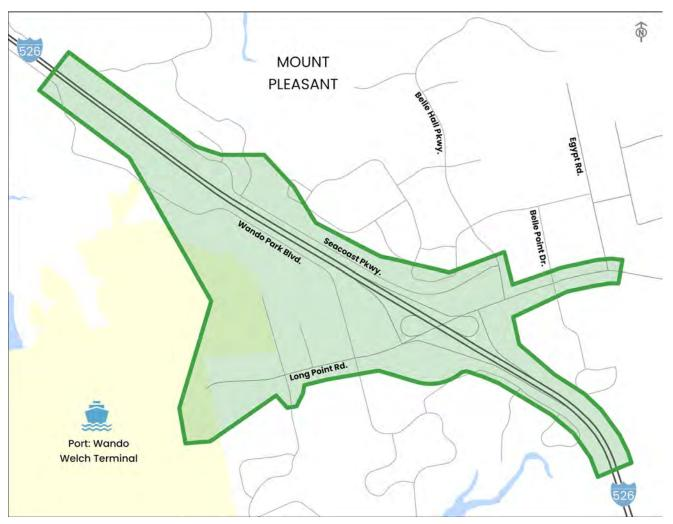
- Inadequate shoulder widths
- Insufficient acceleration/deceleration ramp lengths
- Tightly curved ramps





Long Point Road Interchange Study Area

- 2 miles along I-526
- 1.5 miles along Long Point Road
- Existing interchange: Partial cloverleaf
- 3 water crossings
 - Tributary to Rathall Creek
 - Tributary to Hobcaw Creek
 - Hobcaw Creek
- SCPA Wando Welch Terminal

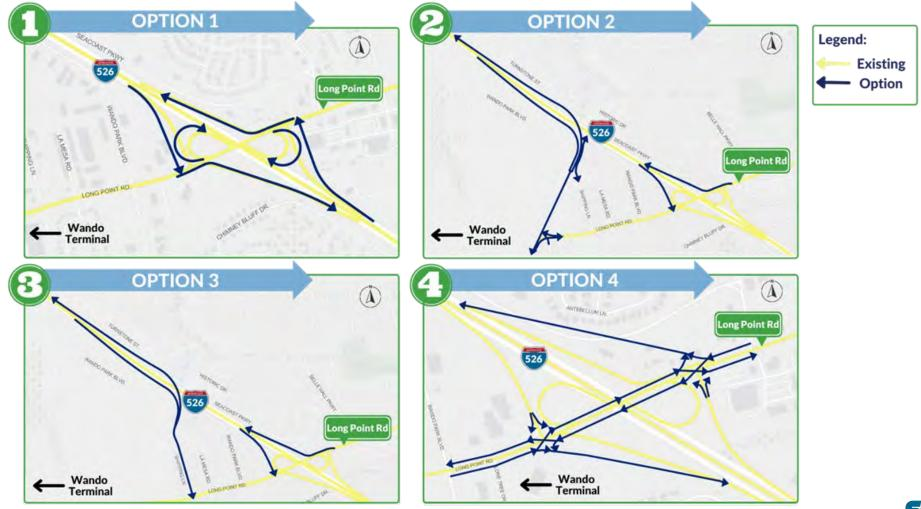






Preliminary Interchange Concepts

Shown at the Public Information Meeting 2: Fall 2021

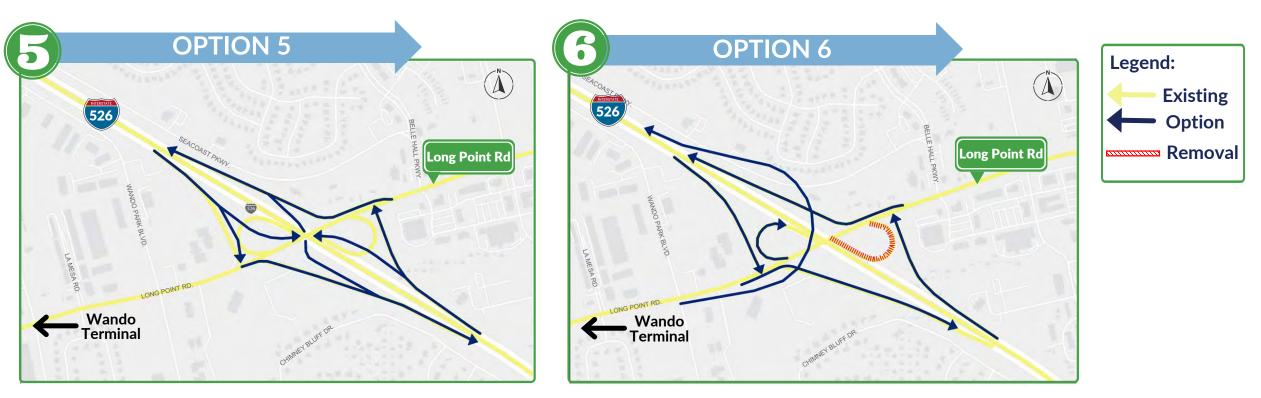






Two New Interchange Concepts

As of June 2022







Proposed Project Schedule

INTERCHANGE

	2022 2023 2024 Spring Summer Fall Winter Spring Summer Fall Winter Spring Summer Fall Winter Spring Summer Fall Winter
Perform Technical Studies	Includes Noise Analysis
Develop Alternatives	Public Information Meeting 1
Analyze Alternatives	
Develop Preferred Alternative	
Prepare Environmental Assessment	Public Hearing
Revise Preferred Alternative	
FHWA Decision	
SCDOT Design- Build Procurement	Right-of-Way early 2024 Construction spring/ summer 2024

Anticipated Public Information Meeting

In-person Public Meeting Thursday, August 2, 2022


R. L. Jones Center391 Egypt Road, Mount Pleasant, SC

What can you expect to see?

- How the PEL is transitioning to NEPA
- Traffic/truck growth in the study area
- Range of alternatives and screening process
- Where we are in the right-of-way and noise processes











Contact Information



www.526LowcountryCorridor.com



www.facebook.com/526Corridor



@526Corridor



info@526LowcountryCorridor.com



Community Office: 5627 Rivers Avenue | North Charleston, SC 29406



843.258.1135 (call or text)



Joy Riley, PE, PMP, DBIA SCDOT Project Manager





